OCHA-ETHIOPIA INFORMATION PRODUCTS AND SERVICES CATALOGUE



Introduction

Background

The mandate of the United Nations Office for the Coordination of Humanitarian Affairs (OCHA) is to mobilize and coordinate effective and principled humanitarian action in partnership with national and international actors. We do this through five core functions: coordination, policy, advocacy, information management and humanitarian financing.

One of the key ways that OCHA provides value to the humanitarian community across all of its core function is through the provision of maps and infographs. While our partners may provide in-depth reporting on a specific sector, OCHA is responsible for providing the big picture of the entire humanitarian environment.

Purpose

This Catalogue provides an overview of OCHA-Ethiopia public information products and services. All products are listed in three categories: reports, infographs and maps. The entries include each product's purpose, frequency and distribution method.

Table of Contents

I. Information Products

A. Reports

Humanitarian Bulletins	4
Situation Reports	4
Press Releases	5
Ethiopia Humanitarian Fund (EHF) Annual Report	5
EHF In-Brief	5
B. Infographics	
Humanitarian Snapshots	6
Funding Update	7
EHF Snapshot	8
On demand Infographic/Visualization	9
C. Maps	
Administrative maps	10
Thematic Maps	11
Who What Where (3W)	12
EHF Projects Maps	13
D. Joint Information Products	
Humanitarian Requirements Document (HRD) and Mid-Year Review	14
Sector Response & Contextual Indicators Dashboards	15
Periodic Monitoring Report (PMR)	16
II. Information Management Services	
HumanitarianResponse.info (HR.info)	17
UNOCHA.Org	17
Documentaries	18
Social Media	18
Humanitarian Kinek	18

I. Information Products

A. Reports

Humanitarian Bulletins

Purpose

The Humanitarian Bulletin provides an update on developments to the humanitarian situation; assessment findings (summaries and links to content); major funding announcements (Government and international donors); policy developments affecting the response; significant new Government /HCT/ICCG/EHF Agency and donor initiatives; best practices and stories from the field. It is compiled by the Strategic Communications Unit based on internal and external inputs from partners.


Frequency

Weekly (every Monday)

Distribution

The Humanitarian Bulletin is distributed to Ethiopia-based humanitarian and donor agencies, OCHA HQ, local and international media, and government counterparts. For more information on the Humanitarian Bulletin, visit

https://www.humanitarianresponse.info/en/operations/ethiopia/documents



Situation Reports

Purpose


The Situation Report is a concise operational document intended to support the coordinated humanitarian response and provide an update on the current needs, response and gaps in the country. It is compiled by the Strategic Communications Unit.

Frequency

Monthly (first week of every month, ahead of the DRMTWG monthly meetings)

Distribution

Humanitarian Bulletin distributed to Ethiopia-based operational partners and Government counterparts. For more information the on Situation Report, visit



https://www.humanitarianresponse.info/en/operations/ethiopia/documents

Press Releases

Purpose

Press Releases serve to bring attention to and inform the media and partners about major humanitarian developments and announcements by providing information and key messages. It is compiled by the Strategic Communications Unit.

Frequency

As required

Distribution

It is distributed to local and international media, humanitarian partners, headquarters and posted on OCHA's website. For more information, visit http://www.unocha.org/Ethiopia

Ethiopia Humanitarian Fund (EHF) Annual Report

Purpose

The Report summarizes achievements of the Fund along with allocations, expenditures and sectoral activities. Beneficiary testimonies on the added value of the Fund along with best practices and innovative projects are also included.

Frequency

Annual

Distribution

The report is distributed to HCT, Cluster member agencies, I/NGOs, Donors, HQ, Government, etc. For more information, visit https://www.humanitarianresponse.info/en/operations/ethiopia/hrf



EHF In-Brief

Purpose


This is a public product that introduces the Fund, summarizing its objective, allocation modality, governance structure and accountability modalities. It serves as a 'Guide to Give' to interested partners.

Frequency

Quarterly

Distribution

The EHF In-Brief is distributed to HCT, Cluster member agencies, I/NGOs, Donors, HQ, Government, etc.



B. Infographics

Humanitarian Snapshots

Purpose

The Humanitarian snapshot is designed to tell a story and visually illustrate a humanitarian situation in the country for advocacy.

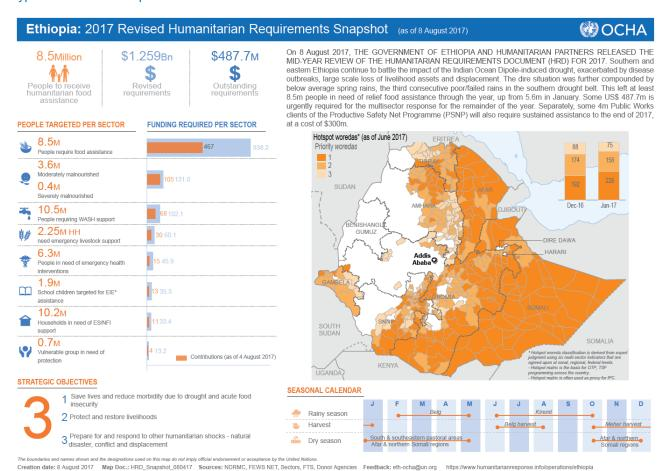
Frequency

The Humanitarian Snapshot is produced monthly or when there is a new emergency or significant change to an existing emergency.

Distribution

The Humanitarian Snapshot is distributed both electronically and hard copy to the HCT, Cluster member agencies, IMOs, Government, Donors, OCHA field offices and made available to humanitarian partners through HR.info. For more information on Humanitarian Snapshot, visit

https://www.humanitarianresponse.info/en/operations/ethiopia/infographics/infographic-type/thematic/infographictype/humanitarian-snapshot



Funding Updates

Purpose

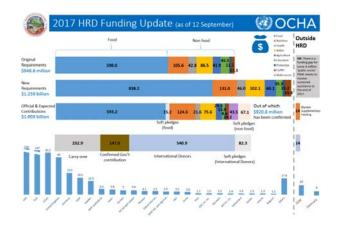
The Funding Update displays the level of funding by cluster or receiving agency for the Humanitarian Requirements Document (HRD).

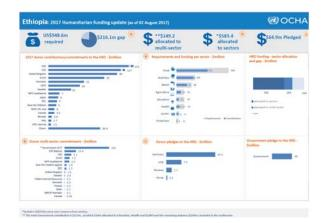
Frequency

The Funding Update is produced every two weeks, before EHCT meetings, and frequently updated. OCHA first updates the funding table per cluster with new input from OCHA's Financial Tracking System. The week before each EHCT meeting, a message is sent to each cluster coordinator/IMO and to some of the focal points in lead agencies, requesting updates. A message is also sent to JEOP, the ten main donors and five main NGO recipients monthly with their funding data, requesting updates. Any new donor data will be cross-checked with the recipient organizations.

Distribution

Hard copies are distributed to Clusters, HCT members, government and donors. They are also distributed electronically to OCHA field offices and made available to humanitarian partners through HR.info site. For more information on Funding Graphics, visit https://www.humanitarianresponse.info/en/operations/ethiopia/infographics





2017 HRD Funding (US\$) Status Summary Table

Sectors	Requirements 2017	Carry-over from 2016	New contribution	Total contribution	Gap	% Coverage of the total requirement
Food	598,000,000	183,000,000	173,027,838	356,027,838	241,972,162	60%
Nutrition	105,600,000	46,000,000	49,666,731	95,666,731	9,933,269	91%
Health	42,800,000		14,954,956	14,954,956	27,845,044	35%
WASH	86,450,296		61,725,244	61,725,244	24,725,052	71%
Agriculture	41,900,000	500,000	25,584,711	26,084,711	15,815,289	62%
Education	45,504,400		13,466,888	13,466,888	32,037,512	30%
Protection	11,100,000	1,600,000	2,389,887	3,989,887	7,110,113	36%
Emergency Shelter/NFI	17,280,000	2,168,995	9,281,436	11,450,431	5,829,569	66%
Multi-sectors			149,167,600	149,167,600		
Total	948,634,696	233,268,995	499,265,291	732,534,286	216,100,410	77%

EHF Overview

Purpose

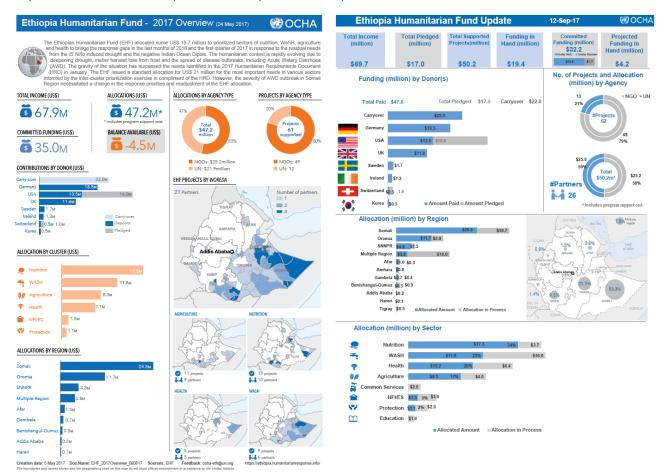
The EHF overview summarizes the Fund activities for the specified period.

Frequency

Quarterly

Distribution

The EHF overview is distributed both electronically and in hard copy to Donors, OCHA field offices and made available to humanitarian partners through HR.info. For more information on the EHF overview, visit https://www.humanitarianresponse.info/en/operations/ethiopia/hrf



On demand Infographs

Purpose

This can include infographs needed on an ad hoc basis like regional profiles, theme specific infographics, etc.

Frequency

Such products are produced as requested/required.

Distribution

They are distributed both electronically and hard copy to OCHA field offices and made available to humanitarian partners through HR.info site. For more information on ad hoc infographs, visit https://www.humanitarianresponse.info/en/operations/ethiopia/infographics

Somali Region: Belg Assessment Summary (as of August 2017)

BASELINE DATA Population: 5.5 million (CSA 2016) Livelihood: agro-pastoralism (30%), pastoralism (60%), sedentary (10%) Raintall Calendar: gu (April - June) and deyr (November - December)

SEASONAL PERFORMANCE

The gu rains were poor, erratic and ceased early except for Fafan, Sitti and parts of Liben and Dawa zones. While there was a temporary improvement in pasture and water availability, a return to drought conditions is expected by end July.

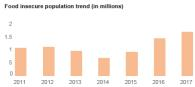
IMPACT

- \bullet The gu harvest is expected to be poor, resulting in short-term grain price spikes. Prospects are better for crops in irrigated fields along rivers.
- Anecdotal reports of significant livestock deaths in Doolo, Jarar, Korahe and some in Liben and Nogob zones drive below average livestock prices and large-scale population movement to IDP camps was reported.
- By end April, some 30,000 AWD cases were treated in 10 zones and roy and Apin, some 30,000 And cases were treated in 10 Zories a measles outbreaks were reported in Doolo, Jarar, Korahe and Nog zones. Overburdened health facilities reported shortages of suppliand personnel.
- · Malnutrition reached nearly 8 000 new admissions per n quarter of 2017. At least 27,687 children were treated for SAM by April 2017
- Of the assessed water sources: 28 per cent of 32 river intakes, 25 per cent of 26,267 birkads, 28 per cent of 155 hafir dams, 55 per cent of hand-dug wells, and 28 per cent of 399 boreholes were non-functional. Latrine coverage is under 3 per cent and only 1 per cent of the IDP population have access to sanitation facilities.
- Only 9 per cent of 228 health centres have functional water sources, 73 per cent have latrines.
- 158 schools were affected by drought, heavy winds or conflict. Primary school drop outs reached 5 per cent (37,034 children 21,145 boys, 15,889 girls).
- DTM-5 identified over 570,000 IDPs with limited access to basic services, 80 per cent live outdoors and in sub-standard shelters.
- Domestic violence, child separation, child marriage and hazardous child labour reportedly increased. The elderly and people with disabilities are often unable to access services; many IDPs experience psychosocial distress

CURRENT RESPONSE

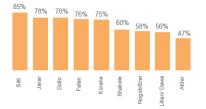
- · Four rounds of relief food distributed to 1.4 million people, school
- feeding for 198,265 students in 229 schools.

 MAM/SAM treatment and management, supported by NGOs in 57 woredas, TSF commodities provided in 62 woredas and blanket supplementary feeding in 21 woredas.



HOTSPOT WOREDAS AS OF JUNE 2017





- The number of malnutrition treatment facilities increased to 924; 29 MHNTs were deployed to provide SAM. MAM and basic emergency health services in remote and IDP communities and 30 000 people were treated for AWD.
- 22,000 IDP households received ES/NFI kits.
- 700,000 people in 48 woredas were dependent on water trucks in 48 woredas
- 218,683 livestock (39,161 HHs) received animal fodder; 320 HHs received forage seed; 348,717 livestock (35,750 HHs) received veterinary services, 253,484 livestock (20,226 HHs) were vaccinated; 38,073 livestock destocked (31,859 HHs), and meat provided to 43,436 HHs. Between 19-25 per cent were female headed households.
- An Emergency Operating Center and technical groups, including six zonal joint case management technical support centers, established to implement the AWD response plan and reinforce surveillance with 56 additional officers. 174 CTCs and CTUs established and 668 health workers deployed by FMOH.

31% of region's population require food assistance



KEY RECOMMENDATIONS

- Ensure continued food (or cash) distribution particularly in hotspot P1 woredas to facilitate the food-MAM-SAM continuum. Strengthen surveillance, screening, and referral; promote infant and young child feeding in emergen-cies (IYCF-E), and train health staff on SAM with AWD management.
- Provide regular nutrition screening and services, child and maternal health, WaSH, shelter and education for IDPs.
- Maintain and expand all AWD forums to regional "whole health approach" surveillance/early warning system including entry points.
- approach surveinancerearly warning system including entry points.

 Complete mapping of AWD CTC/CTUs that need maintenance and improve quality of care in CTCs and HF. Improve supply chain and regional warehouse management and delivery systems. Continue RRT activities with adequate surge capacity for all health threats.

 Scale-up the school feeding program and rehabilitate 158 damaged schools.
- Continue water trucking from July to October 2017, with 125 water trucks for 403 drought-affected kebeles.
- Deploy mobile maintenance teams to repair non-functional boreholes.
 Prioritize the 40 "quick fixes", benefitting 560,000 people. Drill 40 new deep boreholes including connection to water systems.
- Conduct hygiene promotion campaigns and household water treatment chemical distribution in 99 woredas, prioritizing AWD affected and at risk woredas. Construct 500,000 new latrines.
- Mainstream protection in all sectors and increase multi-sector targeting of IDPs and pastoralists. Build partner protection capacity and ensure the availability of psychosocial support. Establish case management systems to track child protection and GBV cases.
- · Provide emergency seeds in lowland agro-pastoralist woredas and support

C. Maps

Administrative Maps

Purpose

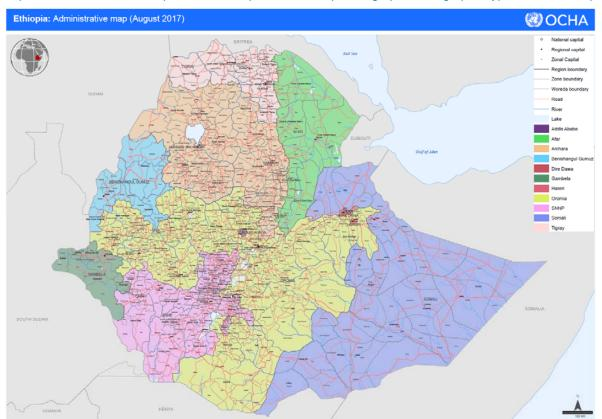
Administrative Maps are country-specific maps that show international boundaries, administrative boundaries including region, zone and woreda and major cities.

Frequency

Administrative Maps are produced whenever there is a major change of the administrative boundaries.

Distribution

Administrative Maps are distributed both electronically and in hard copy to OCHA field offices and made available to humanitarian partners through HR.info. For more information on Administrative Maps, visit https://www.humanitarianresponse.info/en/operations/ethiopia/infographics/infographic-type/reference-maps



Sample Regional Administrative Maps



Thematic Maps

Purpose

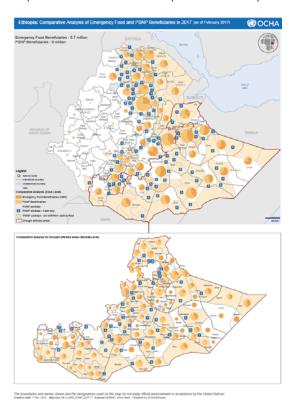
Thematic Maps are designed to show a particular theme in a specific area. They help to see trends and risks in a given country or region. They include hotspot woredas, flood -affected areas, population density maps, etc.

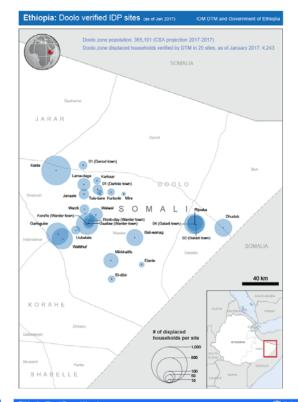
Frequency

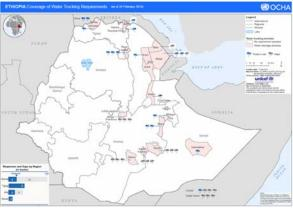
Thematic Maps are produced as needed and frequently updated.

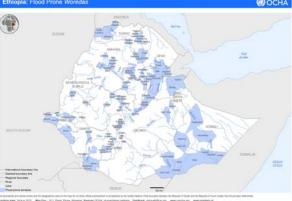
Distribution

Thematic Maps are distributed both electronically and hard copy to OCHA field offices and made available to humanitarian partners through HR.info. For more information on Thematic Maps, visit https://www.humanitarianresponse.info/en/operations/ethiopia/infographics/infographic-type/thematic









Who What Where (3W)

Purpose

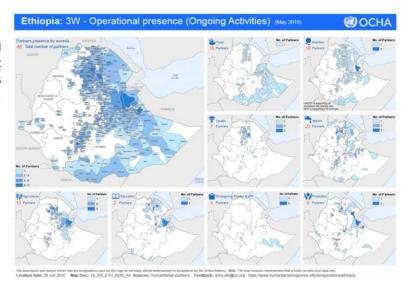
3Ws provide key information regarding which organizations (Who) are carrying out which activities (What) in which locations (Where) in an emergency. It can be a table, map or infographic.

Frequency

Quarterly

Distribution

3Ws are distributed both electronically and in hard copy to Clusters, HCT members, OCHA field offices and made available to humanitarian partners through HR.info. For

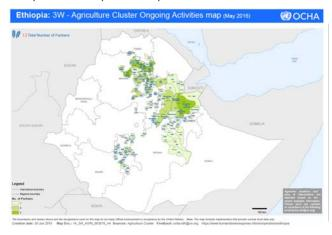


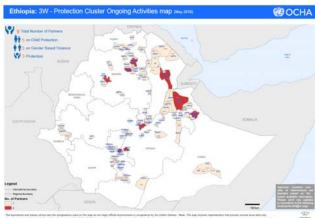
more information on 3W Maps, visit 3Ws are distributed both electronically and in hard copy to Clusters, HCT members, OCHA field offices and made available to humanitarian partners through HR.info. For more information on 3W Maps, visit https://www.humanitarianresponse.info/en/operations/ethiopia/infographics/infographictype/operational-presence





Sample Sector Specific Maps





EHF Project Maps

Purpose

The EHF map shows woredas covered by EHF supported projects and projects' status per sector.

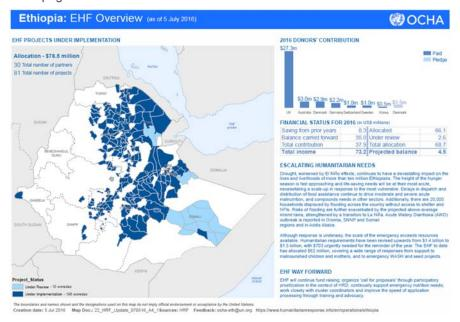
Frequency

The EHF Project Map is produced monthly and updated as needed.

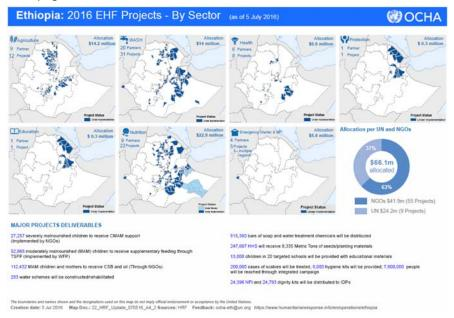
Distribution

The EHF Project Map is distributed both electronically and hard copy to Donors, OCHA field offices and made available to humanitarian partners through HR.info. For more information on EHF map, visit https://www.humanitarianresponse.info/en/operations/ethiopia/hrf

Front page



Back page



D. Joint Information Products

Humanitarian Requirements Document (HRD) and Mid-Year Review

Purpose

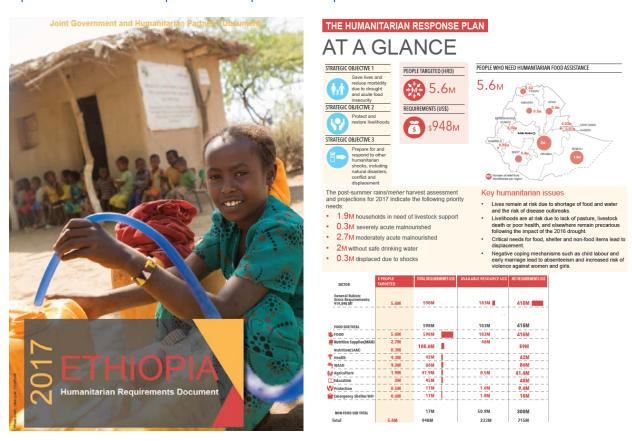
The HRD is a joint Government and Humanitarian Partners' Document prepared to highlight humanitarian needs in the country by sector and calling for a multi-sector response.

Frequency

The HRD is an annual product published in December and the mid-year review takes place in June-July.

Distribution

Hard copies are distributed on the launch date to donors, humanitarian partners and HCT members. It is also made available to humanitarian partners through HR.info. For more information on the HRD, visit https://www.humanitarianresponse.info/en/operations/ethiopia



Sector Response & Contextual Indicators Dashboards

Purpose

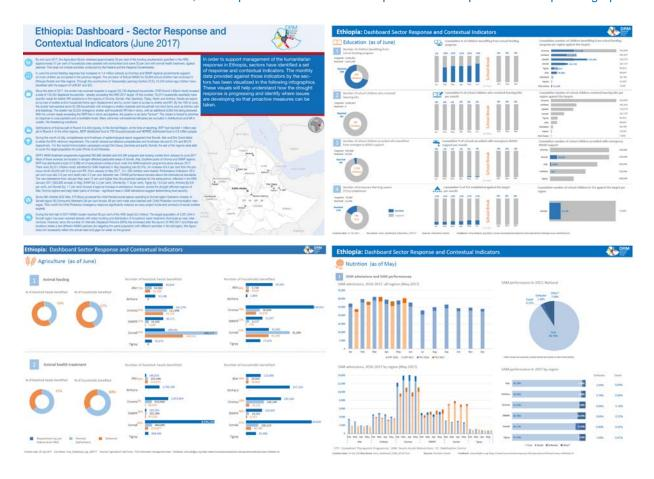
These infographs are produced based on sector indicators used to support management of the humanitarian response. They will help understand how the drought response is progressing and identify where issues are developing so that proactive measures can be taken.

Frequency

Monthly

Distribution

Hard copies are distributed to Clusters, HCT members, government and donors. They are also distributed electronically to OCHA field offices and made available to humanitarian partners through HR.info. For more information on the dashboards, visit https://www.humanitarianresponse.info/en/operations/ethiopia/infographics



Periodic Monitoring Report (PMR)

Purpose

The PMR is populated by OCHA, with the latest available funding data for the period covered and then circulated to the clusters for review and updating. The clusters are also requested to provide the text and key figures. After the cluster input is compiled, the draft PMR is circulated by OCHA to the EHCT members for comments. Any input from donors is cross-checked with the recipient organizations.

Frequency

The PMR is produced three times in the year.

Distribution

The final PMR is posted on HR.info. For more information on the PMR, visit https://www.humanitarianresponse.info/en/operations/ethiopia





Introduction

Ethiopia continues to battle residual needs from the 2015-2016 E/Alino-Induced drought, wastern and bowners pis are in the grip of a new drought this year, which is the result of failed 2016 spring and autumn rains. The remaind of Enishola and humanitarian partners issued a joint 2017 Humanitarian Requirements Document (HRIC)

Sector/Cluster	Requirements	Funded Po	ercentage	People	People	Percentage
	January 2017	Amount US\$ (incl. carry-over from 2016)		Targeted	Reached	
Food	598,000,000	282,973,749	47%	5.6m		
Round 1					5.3m	95%
Round 2 (Ongoing)					4.7m	84%
Agriculture	41,900,000	19,976,578	48%	1.9m (Households)	0.3m (Households)	16%
Education	45,504,400	10,310,000	23%	2m	1.15m (School feeding)	57%(school feeding only)
ES/NFI	17,280,000	2,283,351	13%	0.6M	164,527	29%
Health	42,800,000	5,433,145	13%	4.3m	0.41m	9%
Nutrition	105,600,000	70,534,996	67%			
MAM				2.7m	0.7m	26%
SAM				0.3m	0.02m	7%
Protection	11,100,000	3,084,306	27%	0.6m	9,860	1.7%
WaSH	86,450,296	29,501,314	34%	9.2m	2.35m	25.5%

CLUSTER ACHIEVEMENTS

Donor Agency		Amount
USA	JEOP	64,005,700
USA	WFP	27,630,013
Japan	WFP	2,201,000
Sweden	WFP	1,676,540
Austria	WFP	530,223
Japan	WFP	500,000
Switzerland	WFP	2,979,146
Canada	CARE	451,127
Carry-Over	Carry-Over	183,000,000

People Targeted (HRD)		1.9 milli
People Reached		0.3 milli
Percent Reached		16
No. of Donors		
No.of partners who received funding		
	FUNDING (US\$)	
Requested	Received	Percent Funded
41.9m	20m EHF: 6m CERF: 3m	48%

		USD Equivalent	Location			Activities	
*EHF allocation to Agriculture	Various	6,013,512				Animal feed, Animal health and Slaughter destocking	
CERF	FAO	3,000,004	Somali	Shebelle Korahey Dollo	Gode, Berano and Denan, Boldaley, Kudunbur, Mersin Boh, Danot, Deratoley, Laihlyuub and Galhamu	Animal feed, Animal health and Slaughter destocking	
USA	FAO	950,000	Nationwide			Coordination	
FAO HQ	FAO	400,000	Somali	Dollo, Jarar	Danot, Bokh, Galhamar, Lahel-yuub, Warder, Geladin, Daratole and	Animal feed, Animal Health and Rehabilitation of water point	

II. Information Management Services

Humanitarianresponse.info

Purpose

Humanitarianresponse.info aims to be the central website for information management tools and services, enabling information exchange among operational responders during either a protracted or sudden emergency. It includes maintenance of COD/FOD, assessments, indicators, registry, cluster pages, agency reports and others.

Frequency

The site is regularly updated with latest information products and as required.

Distribution

The site is intended for humanitarian

partners; HCT, Cluster member agencies, I/NGOs, Donors, CSOs, HQ, Government, CSOs, IMOs. For more information, visit https://www.humanitarianresponse.info/en/operations/ethiopia

UNOCHA.ORG/Ethiopia

Purpose

The UNOCHA Ethiopia website was created as a subsidiary website to HR.info and to provide an overview of the humanitarian context in Ethiopia. While HR.info is the repository for all information products related to Ethiopia, including those released by partners for public consumption, the UNOCHA Ethiopia website is designed to contain OCHA products and those produced by OCHA on behalf of the Ethiopia HCT. The website is primarily focused on highlighting the humanitarian situation for the benefit of the Government, HQ, donors and the public.

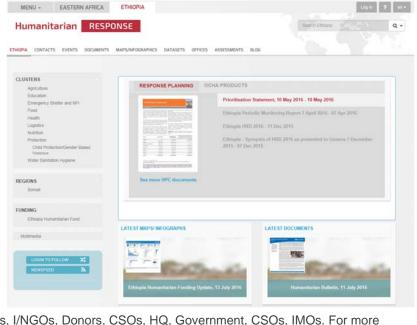
Frequency

The site is regularly updated with latest information products and as required.



Distribution

The site is intended for humanitarian partners, members of the Ethiopia HCT, cluster member agencies, INGOs, donors, CSOs, HQ, Government, IMOs, journalists and the public. For more information, visit http://www.unocha.org/Ethiopia



Documentaries

Purpose

Short documentary films portray the humanitarian situation (crisis, needs, response and gaps), highlight personal stories in the field, interview key humanitarian players, so that humanitarian actors and other partners can make informed decisions and take remedial actions.

Frequency

As required

Distribution

Documentary films are distributed to Ethiopia-based operational partners and Government counterparts, headquarters and posted on OCHA-Ethiopia website. For more information, visit http://www.unocha.org/Ethiopia

Social Media

Purpose

The UNOCHA Ethiopia Twitter page aims to provide a snapshot of and links/photos to the latest developments and products produced focusing on the humanitarian context in Ethiopia. This includes re-posting Tweets composed by humanitarian partners on release of their recent products, as well as highlights from meetings, conferences and events related to the humanitarian situation in Ethiopia. Furthermore, the Twitter page re-posts any Tweets related to global humanitarian affairs and events that highlight humanitarian needs both globally and at country-level.



Frequency

The site is regularly updated with latest information products, links, photos and snapshot on a regular basis and as required

Distribution

The page is intended for humanitarian partners, members of the Ethiopia HCT, cluster member agencies, INGOs, donors, CSOs, HQ, Government, IMOs, journalists and the public.

Humanitarian Kiosk (H.Kiosk)

Purpose

The Humanitarian Kiosk (HKiosk) application provides a range of up-to-the-minute humanitarian related information from emergencies around the world. The application has multiple independant kiosks which reflect locations where UN-OCHA operates or there is an ongoing international humanitarian emergency.

Frequency

As required

Distribution

Document or content placed in the H.Kiosk are for public consumption as anyone can download and install the H.Kiosk app from the iTunes store.



- 쉺 eth-ocha@un.org
- www.unocha.org/ethiopia
- @OCHA_Ethiopia